

PROJECT SITE -



This project is funded by a Streetscapes grant administered by the New York State Department of State through the City of Plattsburgh Downtown Revitalization Initiative.

LOCATION PLAN

SITE PLAN

CITY OF PLATTSBURGH

CITY HALL **41 CITY HALL PLACE** PLATTSBURGH, NY 12901

DOWNTOWN REVITALIZATION INITIATIVE: STREETSCAPE AND RIVERFRONT ACCESS RIVERWALK: BRIDGE TO BROAD STREET

CONSULTANTS:

LANDSCAPE ARCHITECTURE: SARATOGA ASSOCIATES LANDSCAPE ARCHITECTS, ARCHITECTS, ENGINEERS AND PLANNERS, P.C. 21 CONGRESS STREET, SUITE 201 SARATOGA SPRINGS, NY 12866

SURVEY: ROBERT M. SUTHERLAND, PC 11 MACDONOUGH STREET PLATTSBURGH, NY 12901

LIST OF DRAWINGS

GENERAL: COVER SHEET G100 SURVEY: L100 SURVEY/EXISTING CONDITIONS

LANDSCAPE ARCHITECTURE:

L200 L300 L400 L401 L500 L600	DEMOLITION AND EROSION CONTROL PLAN LAYOUT AND MATERIALS PLAN GRADING AND DRAINAGE PLAN GRADING AND DRAINAGE PLAN SITE UTILITY PLAN PLANTING PLAN
L000 L700	SITE DETAILS
L701 L702	SITE DETAILS DRI SIGNAGE
2702	

I. ALL EXISTING UNDERGROUND UTILITIES ARE SHOWN BASED ON AVAILABLE RECORD MAPS. THEIR EXACT LOCATION MAY DIFFER FROM THAT AS SHOWN AND OTHERS MAY EXIST. CONTRACTOR SHALL VERIFY THE LOCATION OF UNDERGROUND UTILITIES PRIOR TO CONSTRUCTION AND SHALL NOTIFY THE DIRECTOR'S REPRESENTATIVE OF ANY DISCREPANCIES WITH THE PLANS. IT SHALL BE THE CONTRACTORS RESPONSIBILITY TO PROCEED WITH CARE IN EXECUTING THE WORK. CONTACT U.F.P.O. 48 HOURS BEFORE DIGGING AT 1-800-962-7962.

2. ANY EXISTING UNDERGROUND UTILITIES DAMAGED DURING CONSTRUCTION OPERATIONS SHALL BE RESTORED TO ORIGINAL CONDITION IN CONFORMANCE WITH THE AGENCY HAVING JURISDICTION. IT IS THE CONTRACTOR'S RESPONSIBILITY TO TAKE THE NECESSARY PRECAUTIONS TO ENSURE THAT EXISTING UTILITIES WILL NOT BE DAMAGED DURING THE COURSE OF NEW CONSTRUCTION. DAMAGED UTILITIES SHALL BE RESTORED AT THE EXPENSE OF THE CONTRACTOR.

3. THE CONTRACTOR SHALL VERIFY EXISTING CONDITIONS IN THE FIELD PRIOR TO COMMENCEMENT OF WORK AND NOTIFY THE OWNER'S REPRESENTATIVE OF ANY CONDITIONS THAT VARY FROM THE PLANS.

4. THE CONTRACTOR SHALL COMPLY WITH ALL PERMIT CONDITIONS.

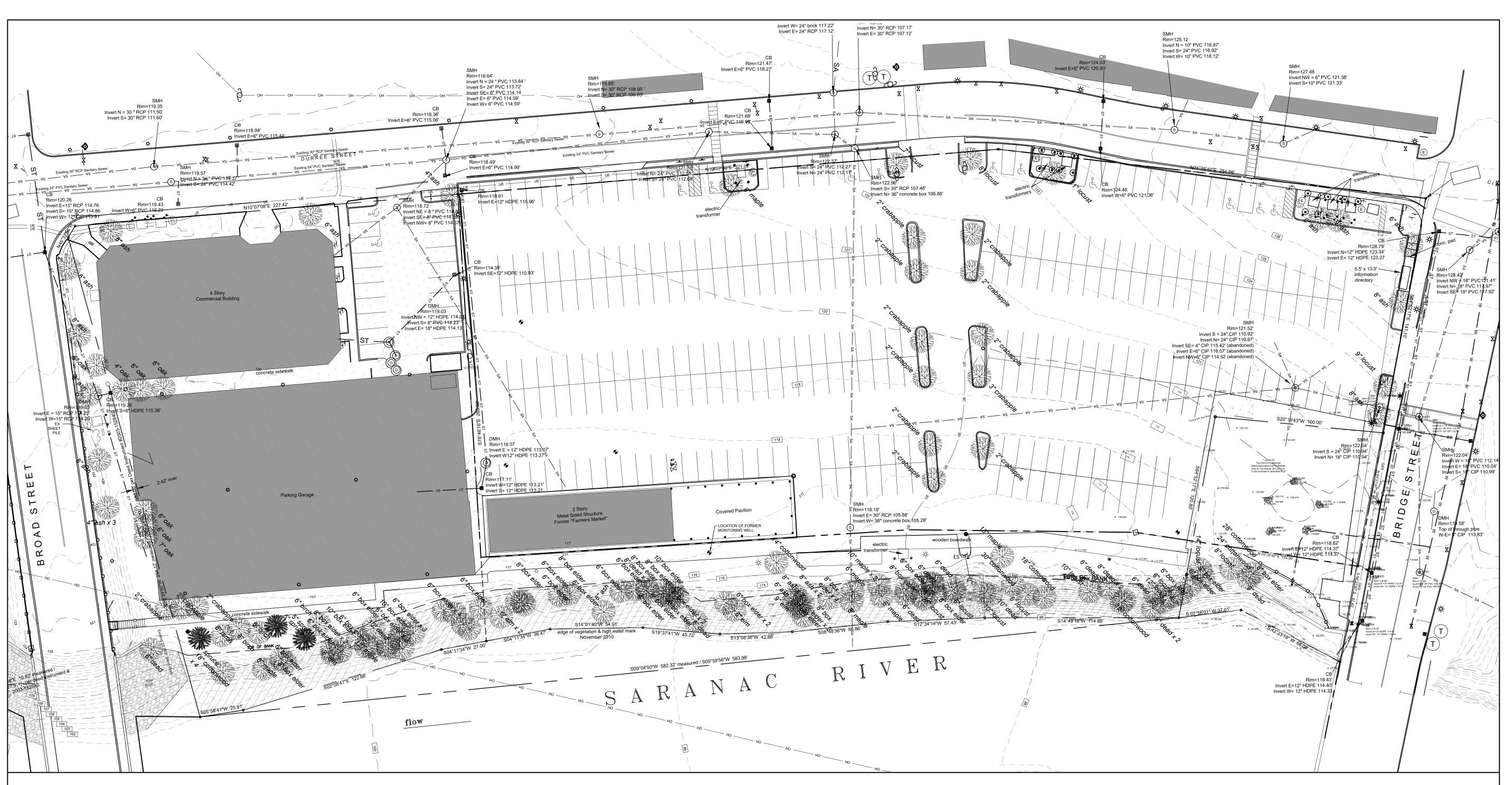
5. THE CONTRACTOR IS RESPONSIBLE FOR CONDUCTING HIS WORK IN A SAFE MANNER. ALL WORK SHALL BE IN ACCORDANCE WITH THE LATEST APPLICABLE O.S.H.A REGULATIONS. 6. THE CONTRACTOR SHALL BE RESPONSIBLE FOR MAINTAINING PUBLIC TRAFFIC IN A SAFE

AND EFFICIENT MANNER AT ALL TIMES DURING THE CONSTRUCTION PERIOD. PROVIDE FENCING, SIGNS, FLAGMEN AND OTHER FACILITIES AS NECESSARY.

7. ALL UNUSABLE EXCESS MATERIALS AND UNSUITABLE SOILS AND DEBRIS SHALL BE REMOVED FROM THE SITE AND DISPOSED OF BY THE CONTRACTOR IN A LEGAL MANNER.

Downtown Revitalization Initiative: Streetscape and **Riverfront Access**

COVER	SHEET	G	61()0
DATE: DRAWN BY: CHECKED BY: PHASE: SCALE:		A LOOM	081118 PROFESSION	
SARATOGA UNAUTHORIZED ALTERATION DOCUMENT IS A VIOLATION NEW YORK STATE EDUCATIO RESERVED SARATOGA ASSO	DF SECTION 7209 OF THE IN LAW. © 2022 ALL RIGHTS	PROJEC	CT #: 1803	9.10
REVISIONS	DESCRIPT	ION	DRAWN	СНК



NOTE:

SURVEY INFORMATION PROVIDED BY ROBERT M. SUTHERLAND, P.C., "ALTA SURVEY SHOWING CERTAIN LANDS OF THE CITY OF PLATTSBURGH: TAX MAP REFERENCE SECTION 207.20 - BLOCK 7 -LOT 14 & LOT 15," PREPARED IN SEPTEMBER AND OCTOBER OF 2018.

MAP NOTES:

- Unauthorized alteration or addition to a survey map bearing a Licensed Land Surveyor's seal is a violation of section 7209, sub-division 2 of the New York State Education Law.
- 2. Only copies from the original of this survey marked with an original of the Land Surveyor's embossed seal shall be considered valid true copies. (mylar prints shall be stamped with the survey(s ink seal with an original signature)
- Certifications indicated hereon signify that this survey was prepared in accordance with the existing Code of Practice for Land Surveys adopted by the New York State Association of Professional Land Surveyors, Inc. Said certifications shall run only to the person for whom the survey is prepared and on his behalf the title company, governmental agency, and lending institution listed hereon, and to the assignees of the lending institution. Certifications are not transferable to additional instructions or subsequent owners.
- 4. Copyright 2018, Robert M. Sutherland, P.C. All rights reserved. 5. The location of sub-surface improvements are approximate and compiled from field location and mapping provided by the respective utility companies. The contractor shall confirm the location of all utilities prior to the commencement of excavation.
- 6. Subject to any findings of an accurate abstract of title or those discoverable by inspection. 7. All easements and right-of-ways of record as indicated in Title Insurance Commitment No. 15-Cen1612-0RT, issued by Old Republic National Title Insurance Company with an effective date of November 17, 2006, or easements and right-of-ways that are discoverable by inspection, are indicated hereon.
- 8. Subject to any and all right of ways and easements of record, if any.
- 9. North arrow and bearings based on grid north NAO 83 New York East zone 18.
- 10. Vertical datum based on NAVD 1988.
- 11. All distances shown hereon are ground distances.
- 12. Riparian rights, if any, have not been established as a result of this survey.
- 13. Building offsets, as shown on this map, are not to be used for construction purposes.
- 14. Missing property corners were not set as a result of this survey.

REFERENCE MAPS:

- 1. "Map of Lands of City of Plattsburgh 44-48 Margaret Street, Plattsburgh." prepared by Joseph J. Martina, L.S. dated September 30, 1974 and filed in the Clinton County Clerk's Office in Book 6 Page 57.
- 2. "Survey Map Showing Parcels of Land(Parcels A-J) owned by City of Plattsburgh Proposed to be conveyed to City Plaza Associates." prepared by Jolly and Russo Land Surveyors dated September 25, 1989 and filed in Clinton County Clerk's Office in Book 19 Page 71.
- 3. "Boundary Survey Portion of Lands of The City of Plattsburgh." prepared by C.T. Male Associates, P.C. dated October 5, 2004 and on file in the office of Robert M. Sutherland, P.C.
- 4. "Map Showing Plattsburgh Gateway-Phase 1 Site Plan." prepared by Robert M. Sutherland, P.C. dated May 12, 2006.

SURVEY LEGEND:

۲	5/8" IRON ROD W/ RMS SURVEY CAP (TO BE SET)	•	MONITORING WELL
~		Е	GAS MARKER
0	FOUND PROPERTY EVIDENCE (AS DESCRIBED)	$\langle \bullet \rangle$	GAS METER
	COMPUTED CORNER	×	GAS VALVE
Ę.	FIRE HYDRANT	E	ELECTRIC METER
\$	SANITARY MANHOLE		DECIDUOUS TREE
	DRAINAGE MANHOLE	*	CONIFEROUS TREE
	CATCH BASIN ROUND	w	WATERLINE
	CATCH BASIN SQUARE	\$A	SANITARY LINE
T	TELEPHONE PEDESTAL	\$ T	STORM LINE
٥	CABLE PEDESTAL	VQE	UNDERGROUND ELECTRIC
\bowtie	WATER VALVE	—— уё т ——	UNDERGROUND TELEPHONE
*	WATER SHUTOFF	QA\$	UNDERGROUND GAS
₩	LIGHT POLE		PROPERTY LINE
\mathcal{O}	UTILITY POLE		ADJOINER PROPERTY LINE
-0-	SIGN		LEASE AREA
0	BOLLARD		PUBLIC EASEMENT AREA
+	MONITORING WELL		


REFERENCE DEEDS:

- 1. City Plaza Associates to City of Plattsburgh by deed dated February 27, 2003 and recorded on Instrument# 2003-152840 on March 12, 2003 in the Clinton County Clerk's Office. 2. Lease to ICV-NY, LLC to City of Plattsburgh by
- deed dated May 26, 2006 and recorded as Instrument# 2006-200533 on November 17, 2006 in the Clinton County Clerk's Office. 3. Richard A. Marks to City of Plattsburgh by deed dated July 9, 2014 and recorded on Instrument#
- 2014-265603 on July 09, 2014 in the Clinton County Clerk's Office.

SARATOGA **ASSOCIATES**

Landscape Architects, Architects, Engineers, and Planners, P.C.

AARON J. DVIDS, P.E. PRESIDENT RMS DBERT M. SU PLATTSBURGH, NY 12901 518.561.6145(PH) 518.561.2496 (Fx) RMSPC.COM



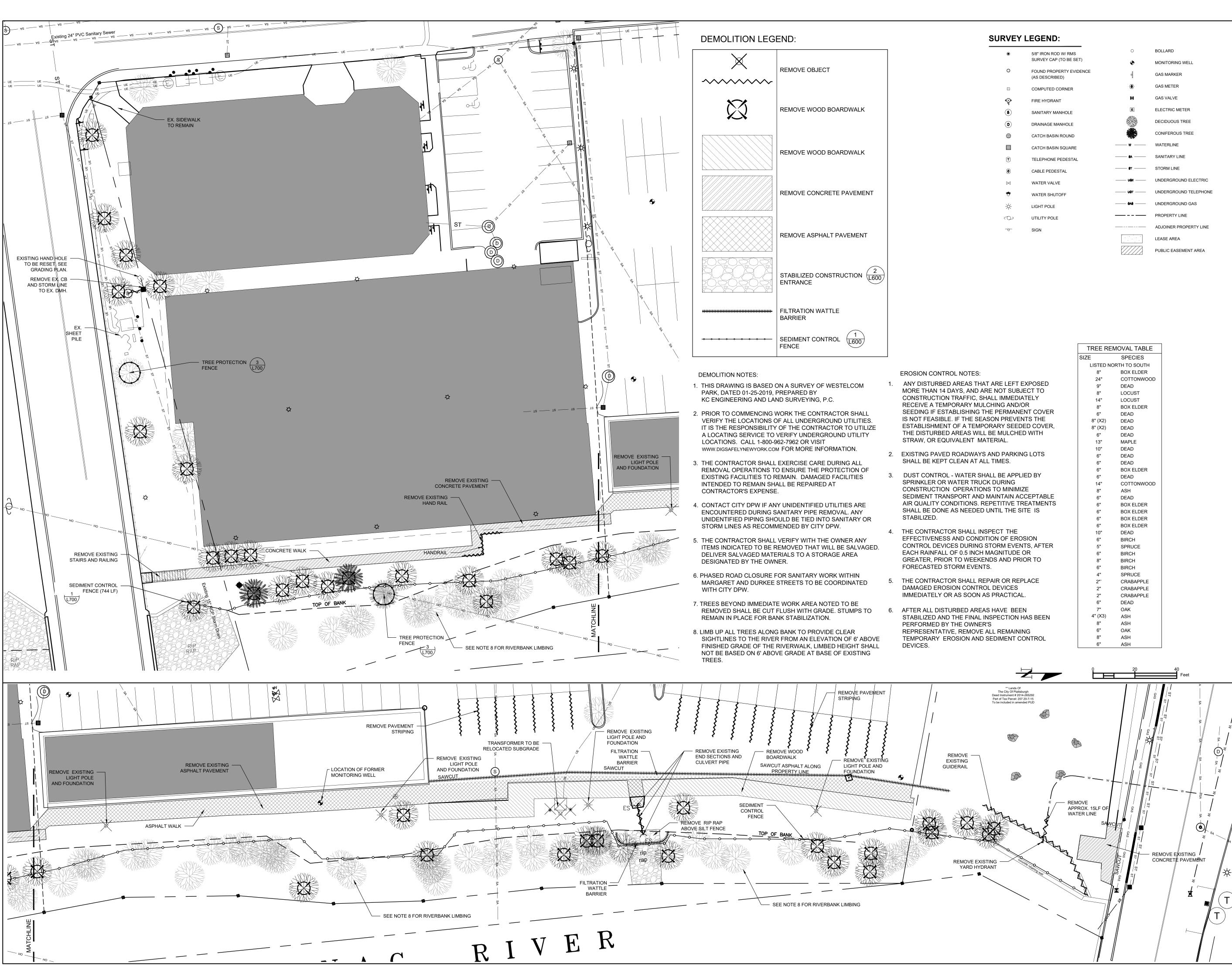
City of Plattsburgh, NY

Downtown Revitalization Initiative: Streetscape and **Riverfront Access**

Riverwalk: Bridge to Broad Streets

NO	DATE	DESCRIPT	ION	DRAWN	СНК
SAR		SSOCIATES		T # 1803	9 10
DOCUMENT NEW YORK	IS A VIOLATION OF STATE EDUCATION SARATOGA ASSOCIA	1-18-2022 ELG/JMM	A LEVEL	OF NEW YOR M. SHEA OB1118 OB1118	
DRA	CKED BY: E SE: 1	ELG/RJM/DMS 00% CD "=30'-0"			

0 30 60 Feet




0	BOLLARD
+	MONITORING WELL
미	GAS MARKER
۲	GAS METER
	GAS VALVE
E	ELECTRIC METER
	DECIDUOUS TREE
*	CONIFEROUS TREE
— w ——	WATERLINE
#A	SANITARY LINE
— \$ T ——	STORM LINE
— V Q E ———	
— VG T ———	UNDERGROUND TELEPHO
- 949	UNDERGROUND GAS
	PROPERTY LINE
	ADJOINER PROPERTY LIN
	LEASE AREA
	PUBLIC EASEMENT AREA

SARATOGA **ASSOCIATES**

Landscape Architects, Architects, Engineers, and Planners, P.C.

AARON J. DVIDS, P.E. PRESIDENT





City of Plattsburgh, NY

Downtown Revitalization Initiative: Streetscape and **Riverfront Access**

NO	DATE	DESCRIP	TION	DRAWN	CHK
SARA	TOGA	ASSOCIATES	PROJEC	CT #: 1803	9.10
	VN BY: CKED BY: CE:	11-18-2022 ELG/JMM ELG/RJM/DMS 100% CD		081118 MARTESSION	

	SIZE	SPECIES
	LISTED NOF	RTH TO SOUTH
	8"	BOX ELDER
	24"	COTTONWOOD
	9"	DEAD
	8"	LOCUST
	14"	LOCUST
_	8"	BOX ELDER
२	6"	DEAD
_	8" (X2)	DEAD
ર ,	8" (X2)	DEAD
	6"	DEAD
	13"	MAPLE
	10"	DEAD
	6"	DEAD
	6"	DEAD
	6"	BOX ELDER
	6"	DEAD
	14"	COTTONWOOD
	8"	ASH
E 'S	6"	DEAD
S	6"	BOX ELDER
	10"	DEAD
	6"	BIRCH
र	5"	SPRUCE
	6"	BIRCH
	8"	BIRCH
	6"	BIRCH
	4"	SPRUCE
	2"`	CRABAPPLE
	2"	CRABAPPLE
	2"	CRABAPPLE
	6"	DEAD
	7"	OAK
	4" (X3)	ASH
	8"	ASH
	6"	OAK
	o "	




LEGEND	
SYMBOL	DESCRIPTION
	CONCRETE PAVEMENT- PEDESTRIAN TRAFFIC (EJ = EXPANSION JOINT)
	GRANITE BLOCK RETAINING WALL L700
	GRANITE CURB
-000	RAILING 13 L701
	TRADITIONAL BENCH
	PLANTER BENCH
\$ \$ \$	BIKE RACKS
0 0	WAYFINDING SIGN 9 L701
TR	TRASH & RECYCLING RECEPTACLE
- × -	PEDESTRIAN LIGHT POLE
	1

SARATOGA **ASSOCIATES**

Landscape Architects, Architects, Engineers, and Planners, P.C.

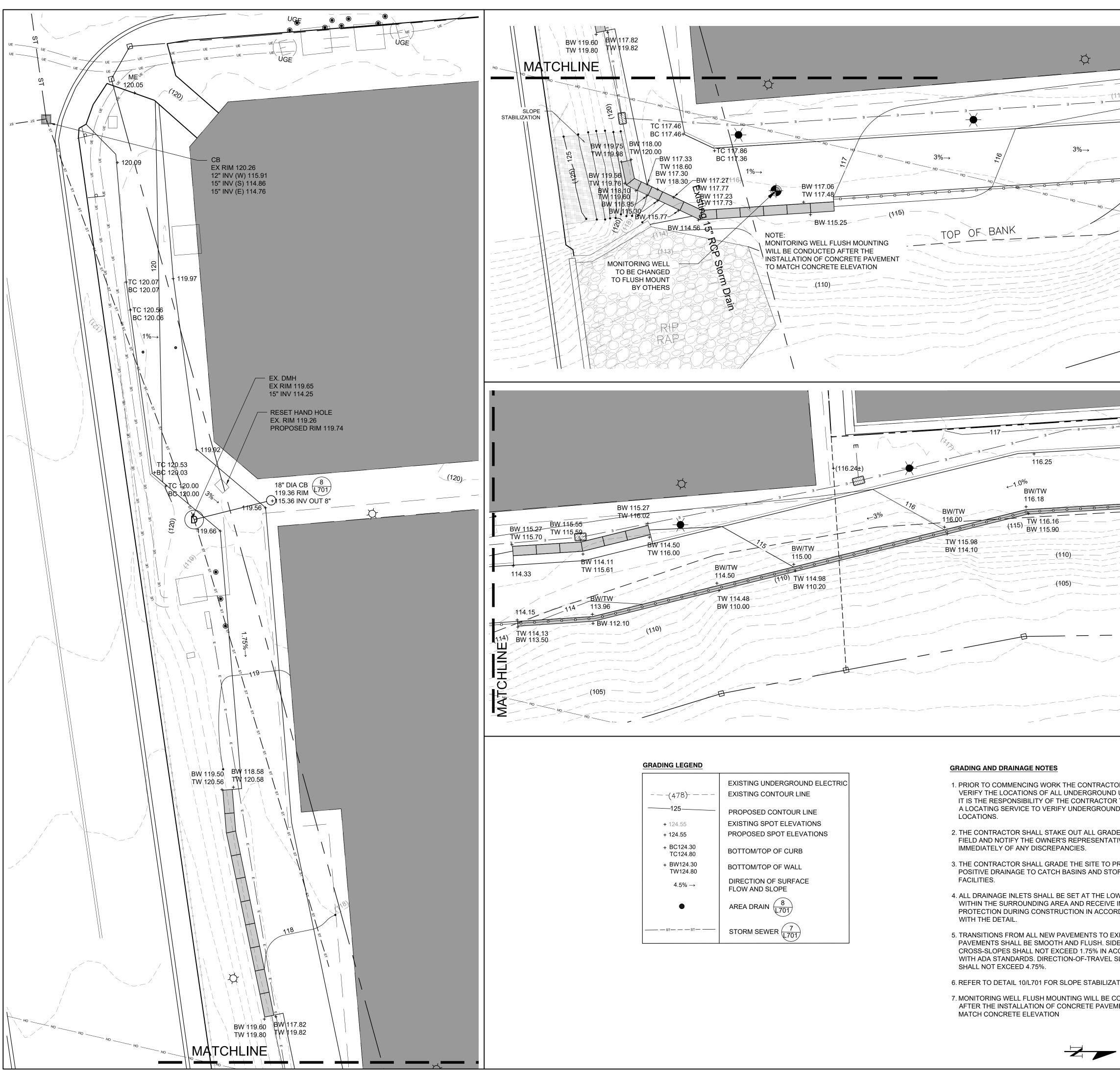
AARON J. DVIDS, P.E. PRESIDENT RMS ROBERT M. SUTHERLAND P.C. PLATTSBURGH, NY 12901 518.561.6145(PH) 518.561.2496 (Fx) RMSPC.COM



City of Plattsburgh, NY

Downtown Revitalization Initiative: Streetscape and **Riverfront Access**

		IT AND RIALS AN		30	0
DOCUMENT NEW YORK S DESERVED S	IS A VIOLATION O STATE EDUCATIO GARATOGA ASSOC VN BY: SKED BY: SE:	OR ADDITION TO THIS FSECTION 7209 OF THE N LAW. © 2022 ALL RIGHTS CATES 11-18-2022 ELG/JMM ELG/RJM/DMS 100% CD 1"=20'-0"	A LONG	OF NEW YOR M. SHEAT	
NO				DRAWN	СНК



- FIELD AND NOTIFY THE OWNER'S REPRESENTAT
- POSITIVE DRAINAGE TO CATCH BASINS AND STO
- WITHIN THE SURROUNDING AREA AND RECEIVE PROTECTION DURING CONSTRUCTION IN ACCOR


- AFTER THE INSTALLATION OF CONCRETE PAVEN

	3 3 -		27 BW 115.5 .70 _∃ TW 115.5	15 9 + B T
115	3%→	114.33 114.33 114.15	114	
	115)			
	Ho		H0	
			_/	
	117			
→ → → → → → → → → → → → → → → → → → →	C 116.92 C 116.42 TC 116.88 BC 116.38	1.0	TC 117.25 BC 116.75 TC 116.71 BC 116.21	
BW/TW 116.43	<u> </u>			
			MATCHLINE	
OR SHALL D UTILITIES. R TO UTILIZE ID UTILITY				
DES IN THE TIVE				
PROVIDE ORM WATER				
DW POINT INLET RDANCE				
XISTING DEWALK CCORDANCE SLOPES				
ATION CONDUCTED MENT TO				
		20		40 Feet

SARATOGA **ΛSSOCIATES**

Landscape Architects, Architects, Engineers, and Planners, P.C.

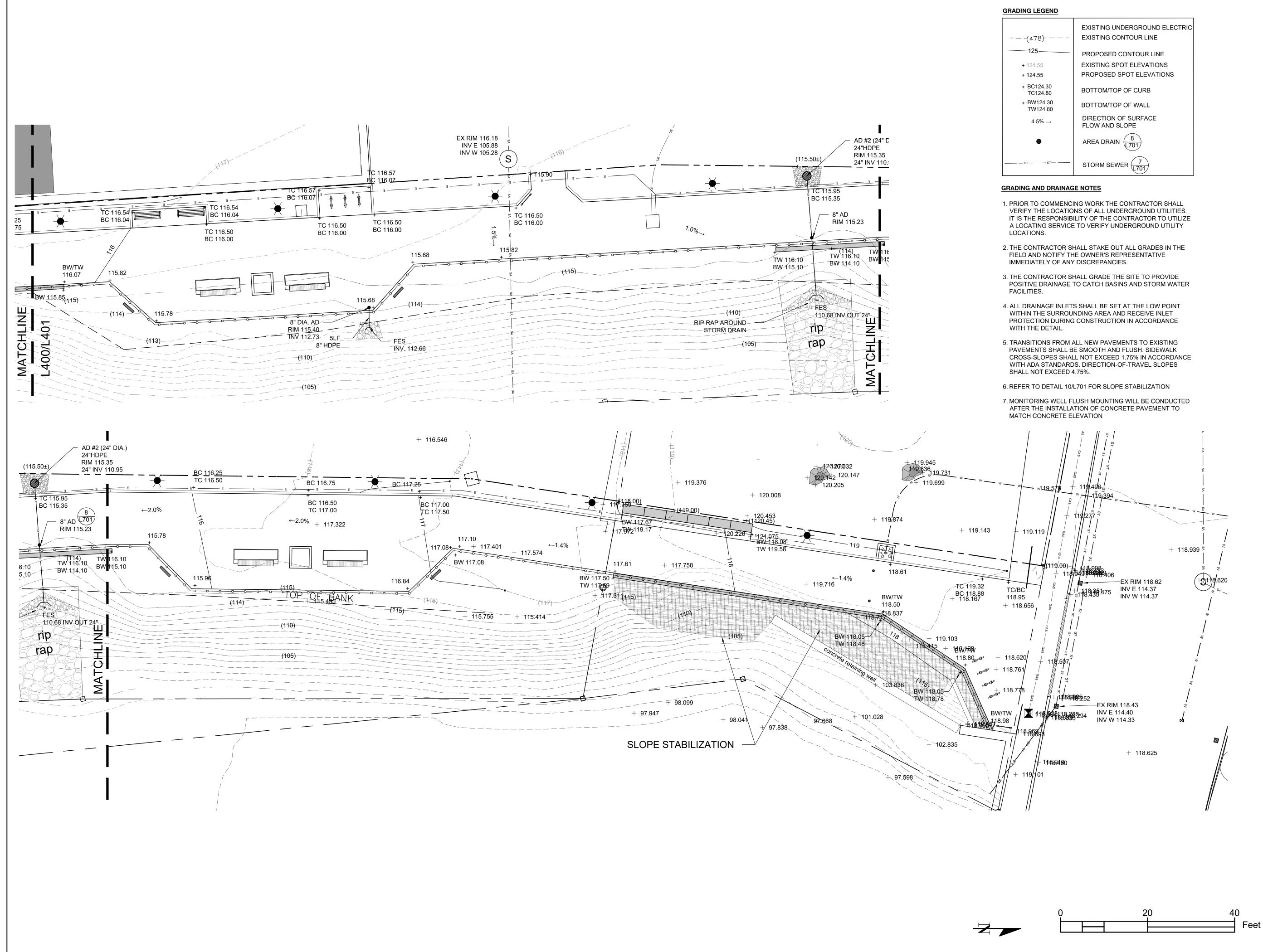
AARON J. DVIDS, P.E. PRESIDENT RMS OBERT M. SUTHERLAND P PLATTSBURGH, NY 12901 518.561.6145(PH) 518.561.2496 (Fx) RMS PC.COM



City of Plattsburgh, NY

Downtown Revitalization Initiative: Streetscape and **Riverfront Access**

•••	ADIN DRAIN PLA			40	0
DATE	E: 1 NN BY: E CKED BY: E SE: 1	I1-18-2022	A LOUND	NA. SHEA	
UNAUTHORI DOCUMENT	ZED ALTERATION O	SSOCIATES I ADDITION TO THIS SECTION 7209 OF THE LEW. © 2022 ALL RIGHTS	PROJEC	CT #: 1803	39.10
NO	SIONS DATE	DESCRIPT	ION	DRAWN	СНК



78)	EXISTING UNDERGROUND ELECT EXISTING CONTOUR LINE
5	PROPOSED CONTOUR LINE
.55	EXISTING SPOT ELEVATIONS
.55	PROPOSED SPOT ELEVATIONS
124.30 124.80	BOTTOM/TOP OF CURB
/124.30 /124.80	BOTTOM/TOP OF WALL
.5% →	DIRECTION OF SURFACE FLOW AND SLOPE
•	
— — st— ——	

SΛ**R**Λ**T**O**G**Λ **ΛSSOCIATES**

Landscape Architects, Architects, Engineers, and Planners, P.C.

AARON J. DVIDS, P.E. PRESIDENT

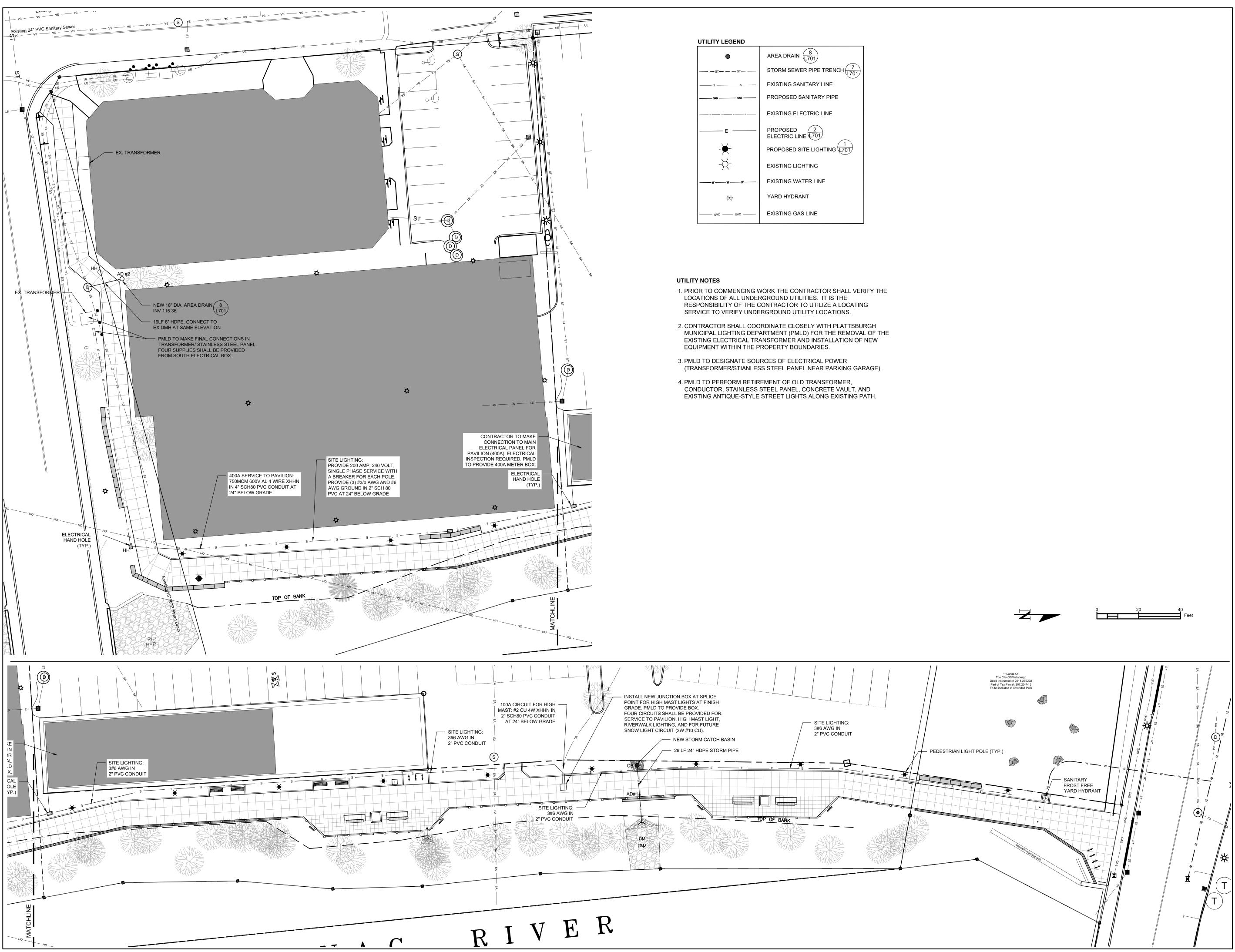
RMS OBERT M. SUTHERLAND P PLATTSBURGH, NY 12901 518.561.6145(PH) 518.561.2496 (FX) RMSPC.COM



City of Plattsburgh, NY

Downtown Revitalization Initiative: Streetscape and **Riverfront Access**

NO	DATE	DESCRIP	TION	DRAWN	CHK
SARA	ATOGA /	ASSOCIATES	PROJEC	CT #: 1803	9.10
DOCUMENT NEW YORK NESERVED	FIS A VIOLATION O STATE EDUCATION SARATOGA ASSOC		* LES	OF NEW YOR	× Měst
	WN BY: CKED BY: SE:	11-18-2022 ELG/JMM ELG/RJM/DMS 100% CD 1"=10'-0"	A CONTRACTOR	081118 PROFESSION	Ĩ
GRADING AND DRAINAGE PLAN					



SΛ**R**Λ**T**O**G**Λ **ΛSSOCIATES**

Landscape Architects, Architects, Engineers, and Planners, P.C.

PRESIDENT RMS ROBERT M. SUTHERLAND P.C PLATTSBURGH, NY 12901 518.561.6145(PH) 518.561.2496 (Fx) RMSPC.COM

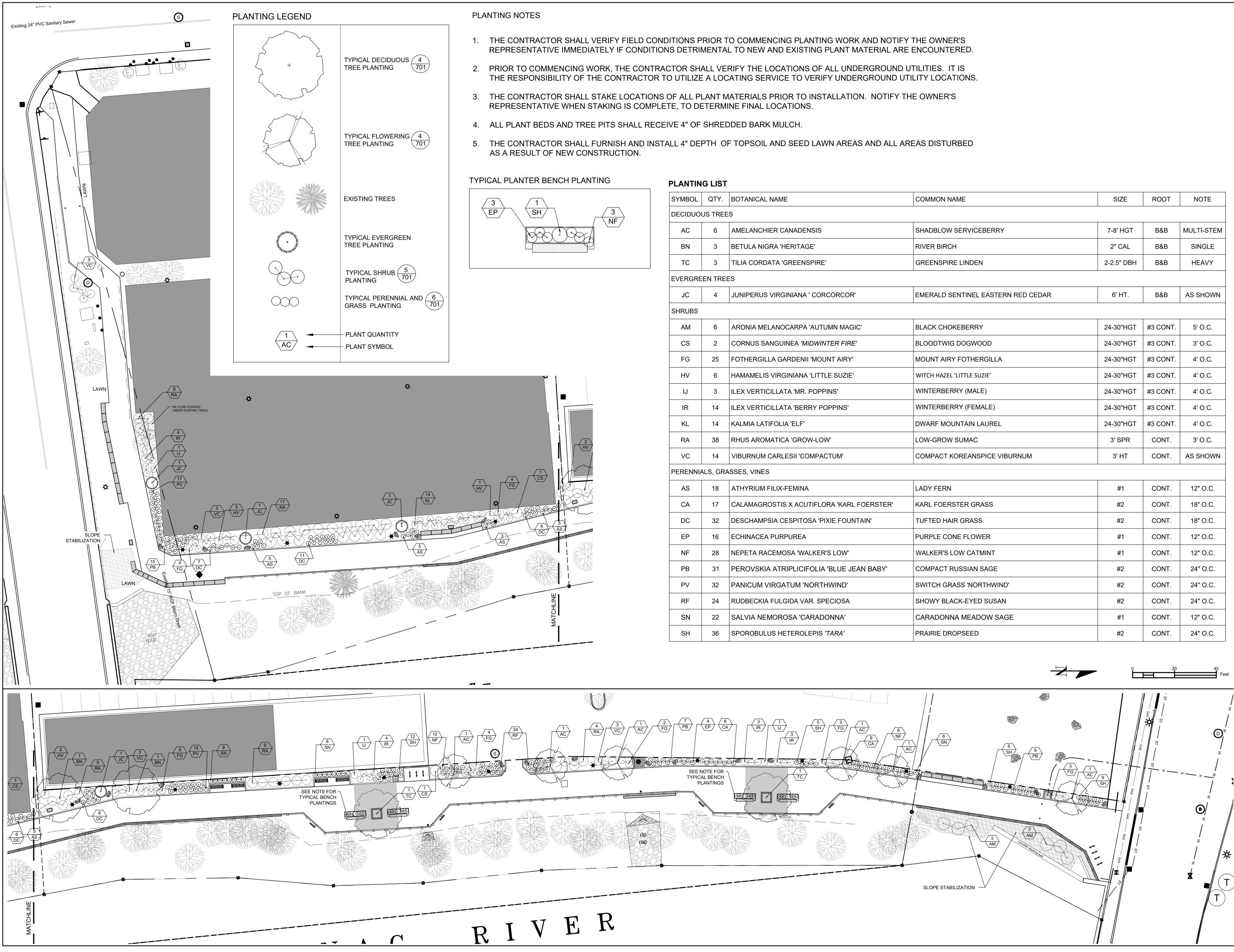
AARON J. DVIDS, P.E.



City of Plattsburgh, NY

Downtown Revitalization Initiative: Streetscape and **Riverfront Access**

PHA SCA	SE: LE:	ELG/RJM/DMS 100% CD 1"=20'-0"		The FESSION	~
UNAUTHOI DOCUMEN NEW YORK RESERVED	RIZED ALTERATION T IS A VIOLATION (STATE EDUCATIO SARATOGA ASSO	11-18-2022	PROJEC	OF NEW YOR N. SHE 081118	9.10 *
NO	DATE	DESCRIPT	ION	DRAWN	СНК




PLANTIN	IG LIST					
SYMBOL	QTY.	BOTANICAL NAME	COMMON NAME	SIZE	ROOT	NOTE
DECIDUO	US TREE	S				
AC	6	AMELANCHIER CANADENSIS	SHADBLOW SERVICEBERRY	7-8' HGT	B&B	MULTI-STEM
BN	3	BETULA NIGRA 'HERITAGE'	RIVER BIRCH	2" CAL	B&B	SINGLE
TC	3	TILIA CORDATA 'GREENSPIRE'	GREENSPIRE LINDEN	2-2.5" DBH	B&B	HEAVY
EVERGRE	EEN TREI	ES				
JC	4	JUNIPERUS VIRGINIANA ' CORCORCOR'	EMERALD SENTINEL EASTERN RED CEDAR	6' HT.	B&B	AS SHOWN
SHRUBS						
AM	6	ARONIA MELANOCARPA 'AUTUMN MAGIC'	BLACK CHOKEBERRY	24-30"HGT	#3 CONT.	5' O.C.
CS	2	CORNUS SANGUINEA 'MIDWINTER FIRE'	BLOODTWIG DOGWOOD	24-30"HGT	#3 CONT.	3' O.C.
FG	25	FOTHERGILLA GARDENII 'MOUNT AIRY'	MOUNT AIRY FOTHERGILLA	24-30"HGT	#3 CONT.	4' O.C.
HV	6	HAMAMELIS VIRGINIANA 'LITTLE SUZIE'	WITCH HAZEL 'LITTLE SUZIE'	24-30"HGT	#3 CONT.	4' O.C.
IJ	3	ILEX VERTICILLATA 'MR. POPPINS'	WINTERBERRY (MALE)	24-30"HGT	#3 CONT.	4' O.C.
IR	14	ILEX VERTICILLATA 'BERRY POPPINS'	WINTERBERRY (FEMALE)	24-30"HGT	#3 CONT.	4' O.C.
KL	14	KALMIA LATIFOLIA 'ELF'	DWARF MOUNTAIN LAUREL	24-30"HGT	#3 CONT.	4' O.C.
RA	38	RHUS AROMATICA 'GROW-LOW'	LOW-GROW SUMAC	3' SPR	CONT.	3' O.C.
VC	14	VIBURNUM CARLESII 'COMPACTUM'	COMPACT KOREANSPICE VIBURNUM	3' HT	CONT.	AS SHOWN
PERENNI	ALS, GRA	ASSES, VINES			•	
AS	18	ATHYRIUM FILIX-FEMINA	LADY FERN	#1	CONT.	12" O.C.
CA	17	CALAMAGROSTIS X ACUTIFLORA 'KARL FOERSTER'	KARL FOERSTER GRASS	#2	CONT.	18" O.C.
DC	32	DESCHAMPSIA CESPITOSA 'PIXIE FOUNTAIN'	TUFTED HAIR GRASS	#2	CONT.	18" O.C.
EP	16	ECHINACEA PURPUREA	PURPLE CONE FLOWER	#1	CONT.	12" O.C.
NF	28	NEPETA RACEMOSA 'WALKER'S LOW'	WALKER'S LOW CATMINT	#1	CONT.	12" O.C.
PB	31	PEROVSKIA ATRIPLICIFOLIA 'BLUE JEAN BABY'	COMPACT RUSSIAN SAGE	#2	CONT.	24" O.C.
PV	32	PANICUM VIRGATUM 'NORTHWIND'	SWITCH GRASS 'NORTHWIND'	#2	CONT.	24" O.C.
RF	24	RUDBECKIA FULGIDA VAR. SPECIOSA	SHOWY BLACK-EYED SUSAN	#2	CONT.	24" O.C.
SN	22	SALVIA NEMOROSA 'CARADONNA'	CARADONNA MEADOW SAGE	#1	CONT.	12" O.C.
SH	36	SPOROBULUS HETEROLEPIS 'TARA'	PRAIRIE DROPSEED	#2	CONT.	24" O.C.

SARATOGA **ASSOCIATES**

Landscape Architects, Architects, Engineers, and Planners, P.C.

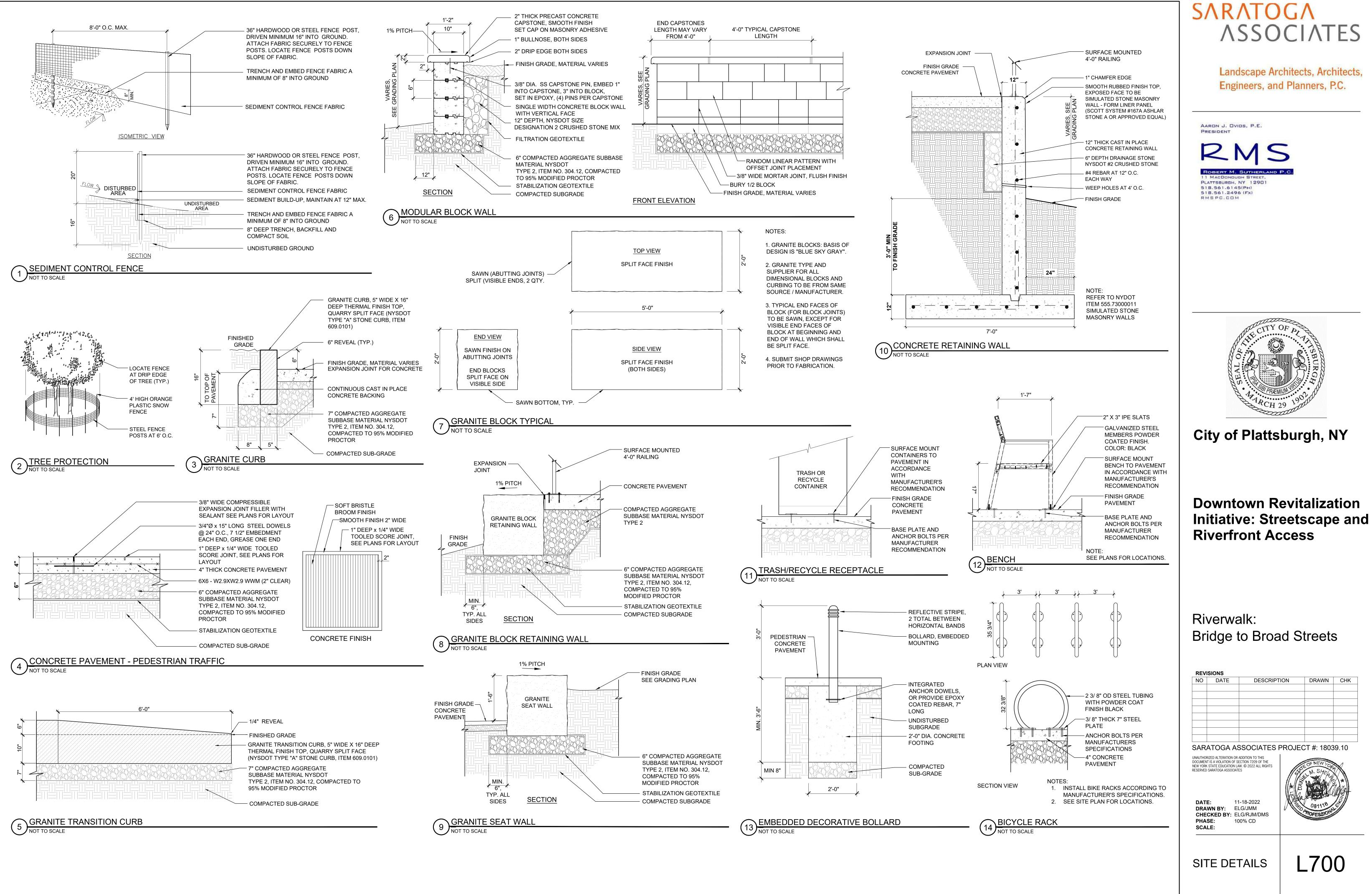
AARON J. DVIDS, P.E. PRESIDENT RMS ROBERT M. SUTHERLAND P. PLATTSBURGH, NY 12901 518.561.6145(PH) 518.561.2496 (FX) RMSPC.COM

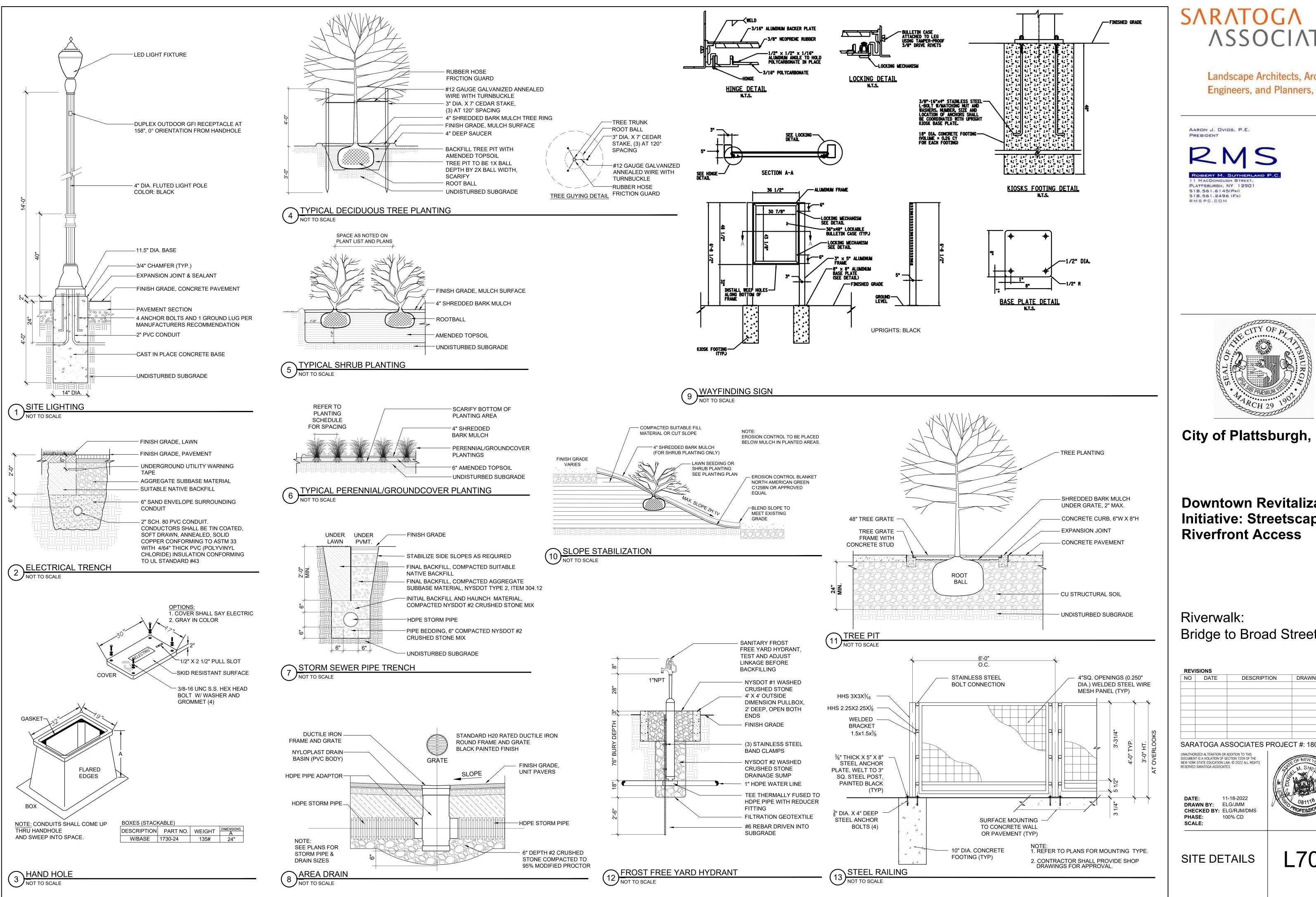


City of Plattsburgh, NY

Downtown Revitalization Initiative: Streetscape and **Riverfront Access**

REVI	SIONS				
NO	DATE	DESCRIPT	ION	DRAWN	CHK
SARA	ATOGA AS	SSOCIATES F	PROJEC	T #: 1803	9.10
RESERVED DATE DRAN	SARATOGA ASSOCIAT E: 11 WN BY: EI CKED BY: EI SE: 10	I-18-2022 _G/JMM	The Dawner	N. SHE	
PLANTING PLAN		Le	600	0	





ASSOCIATES

Landscape Architects, Architects, Engineers, and Planners, P.C.

City of Plattsburgh, NY

Downtown Revitalization Initiative: Streetscape and

Bridge to Broad Streets

NO	DATE	DESCRIP		DRAWN	CHK
	DAIL	DEGOR			
			11.115		
	WN BY: E KED BY: E E:	11-18-2022 ELG/JMM ELG/RJM/DMS 100% CD	A LEW SO	081118 PROFESSION	



INSTALLATION:

- 1. THE SIGN SHALL BE INSTALLED WITHIN ONE WEEK OF COMMENCEMENT OF WORK. 2. THE SIGN SHALL BE ERECTED IN A PROMINENT LOCATION AND SECURED FROM
- VANDALISM.
- 3. SIGN MUST BE MAINTAINED FOR AT LEAST 60 DAYS AFTER CONSTRUCTION COMPLETION AND REMAIN PLUMB, LEVEL, AND IN GOOD CONDITION.

MATERIAL AND SIZE:

- 1. MEDIUM DENSITY OVERLAY EXTERIOR GRADE PLYWOOD WITH GRADE B SURFACE VENEERS (MDO B-B EXT-APA).
- 2. EXTERIOR GRADE PRINTED SIGNS, SUCH AS CLOSED CELL PVC FOAMBOARD,
- MOUNTED ON APA EXTERIOR GRADE SHEETS ARE ACCEPTABLE. 3. SIGNS SHALL BE HORIZONTAL FORMAT 4 FEET BY 8 FEET IN SIZE.
- CONTENT:
- 1. ADOBE ILLUSTRATOR AND PDF FILES TO BE PROVIDED TO CONTRACTOR FOR
- PRINTING. 2. THE SIGN SHALL BE FABRICATED BY A PROFESSIONAL SIGN MANUFACTURER.
- 3. LETTERING AND STRIPING SHALL BE UNIFORM WITH SHARP, NEAT PROFILES.
- 4. THE SIZE OF TEXT AND LOGOS MUST BE PROPORTIONAL TO THAT SHOWN ON THE SIGN TEMPLATE.

1 DRI SIGNAGE

3LUE RGB 0/119/200 HEX #0077C8

LOGO: PANTONE 3005 C BLUE FADE ON STATE CMYK 100/31/0/0 CMYK 100/90/6/1 TO 71/15/0/0 PANTONE 13(RGB 35/62/144 TO 30/169/225 HEX #233E90 TO #1EA9E1


LOGO: GOLD CMYK 0/32/10 RGB 242/169, HEX #F2A900



Landscape Architects, Architects, Engineers, and Planners, P.C.

AARON J. OVIDS, P.E. PRESIDENT

RMS ROBERT M. SUTHERLAND P.C 11 MACDONDUGH STREET, PLATTSBURGH, NY 12901 518.561.6145(PH) 518.561.2496 (Fx) RMSPC.COM



City of Plattsburgh, NY

Downtown Revitalization Initiative: Streetscape and **Riverfront Access**

NO	DATE	DESCRIPT	ION	DRAWN	CHK
SARA	TOGA	ASSOCIATES I	PROJEC	CT #: 1803	39.10
DATE DRAV	STATE EDUCATIO SARATOGA ASSOC VN BY: CKED BY: SE:	11-18-2022	A LONG	OF NEW YOR	
DRI SIGNAGE					